3D Magnetization vector inversion based on fuzzy clustering

Jiajia Sun

Department of Earth and Atmospheric Sciences

University of Houston

04/30/2021

Challenges with magnetic data interpretation

- 1. Remanence exists in many situations, including resource exploration (e.g., IOCG deposit) and large scale crustal studies
- 2. Total magnetization directions unknown.
- Simply ignoring remanence results in misinterpretation of magnetic anomalies.
- 4. In case of strong remanence, conventional susceptibility inversion (e.g., Li & Oldenburg, 1996) fails.

Current approaches

1. <u>Direction estimation</u>

- Helbig (1962), Lourenco & Morrison (1973), Fedi et al. (1994), Phillips (2005),
 Dannemiller & Li (2006), etc.
- Only good for isolated and compact bodies

2. <u>Transformation</u>

- Nabighian (1972), Paine et al., (2001), Li et al. (2010), Pilkington & Beiki (2013), etc.
- For 3D, only weakly dependent transforms available
- Only susceptibilities are recovered.

3. Magnetization vector inversion

- Wang et al. (2004), Kubota & Uchiyama (2005), Lelievre & Oldenburg (2009), Ellis et al., (2012), etc.
- Recovers total magnetization vectors
- Applicable to sources of any geometry and distribution

Conventional Magnetization vector inversion

$$\varphi(\mathbf{m}) = \left\| \mathbf{W}_d (\mathbf{d}^{obs} - \mathbf{Gm}) \right\|_2^2 + \beta \left\| \mathbf{W}_m (\mathbf{m} - \mathbf{m}_{ref}) \right\|_2^2$$

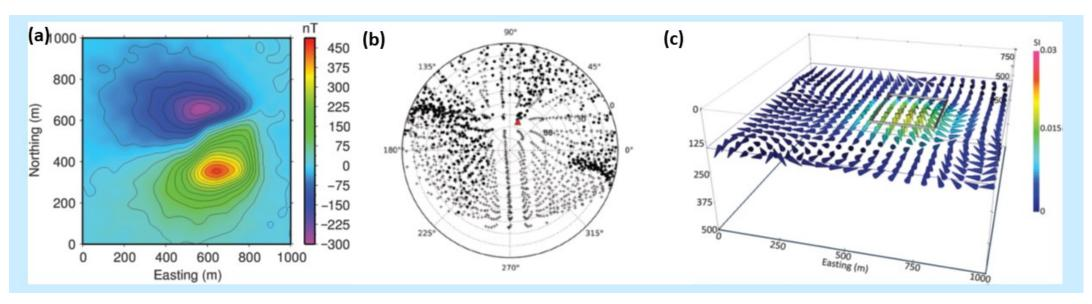


Figure 1: (a) Total-field anomaly caused by a source body magnetized in the direction of (I = 65° , D = 75°) under inducing field in the direction of (I = 10° , D = -25°). (b) Magnetization directions recovered from unconstrained MVI displayed in a polar plot. (c) The recovered magnetization vectors at z = 150 m. (Li and Sun, 2016)

Magnetization clustering inversion

$$\varphi(\mathbf{m}; u_{jk}, \mathbf{v}_k) = \left\| \mathbf{W}_d(\mathbf{d}^{obs} - \mathbf{Gm}) \right\|_2^2 + \beta \left\| \mathbf{W}_m(\mathbf{m} - \mathbf{m}_{ref}) \right\|_2^2$$

$$+ \lambda \left(\sum_{j=1}^M w_j^2 \sum_{k=1}^C u_{jk}^q \left\| \hat{\mathbf{J}}_j - \hat{\mathbf{v}}_k \right\|_2^2 + \eta \sum_{k=1}^C \left\| \hat{\mathbf{v}}_k - \hat{\mathbf{t}}_k \right\|_2^2 \right)$$

- The clustering term limits recovered magnetization directions to only a few possibilities
- Encourages <u>clustering</u> among inverted directions in an inclination-declination plane
- Results in <u>region-wise consistency</u> among inverted directions in spatial domain

What is clustering?

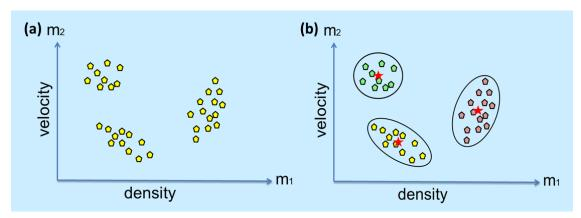


Figure 2: (a) Data to be clustered. (b) Clustering results.

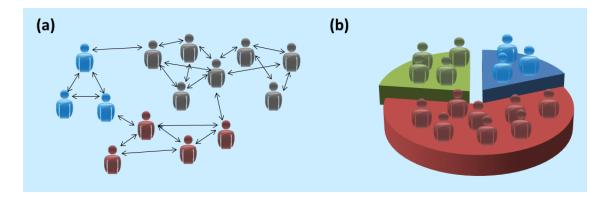


Figure 3: Applications of clustering: (a) Social network analysis. (b) Market segmentation.

Iterative minimization algorithm

Given initial model, \mathbf{m} , initial cluster centers, \mathbf{v}_k . Choose number of magnetization directions, C.

Repeat for i = 1, 2, ...

1. Update membership value u_{jk} $u_{ik} = \left\| \mathbf{m}_{i} - w_{i} \hat{\mathbf{v}}_{k} \right\|_{2}^{2} \left\| \frac{1}{q-1} / \sum_{i=1}^{C} \left\| \mathbf{m}_{j} - w_{j} \hat{\mathbf{v}}_{i} \right\|_{2}^{2} \right\|_{q-1}^{2}$

2. Update model
$$\mathbf{m}$$

$$(\mathbf{G}^T \mathbf{W}_d^T \mathbf{W}_d \mathbf{G} + \beta \mathbf{W}_m^T \mathbf{W}_m + \lambda \sum_{i=1}^C \hat{\mathbf{U}}_k)_{\mathbf{m}}$$

$$= \mathbf{G}^{T} \mathbf{W}_{d}^{T} \mathbf{W}_{d} \mathbf{d}^{obs} + \beta \mathbf{W}_{m}^{T} \mathbf{W}_{m} \mathbf{m}_{ref} + \lambda \sum_{k=1}^{C} \widetilde{\mathbf{U}}_{k} \widetilde{\mathbf{W}} \widetilde{\mathbf{V}}_{k}$$

3. Update cluster center,

$$\hat{\mathbf{v}}_{k} = \frac{\sum_{j=1}^{M} u_{jk}^{q} w_{j} \mathbf{m}_{j} + \eta \hat{\mathbf{t}}_{k}}{\sum_{j=1}^{M} u_{jk}^{q} w_{j}^{2} + \eta}$$

- 4. Calculate relative model update $\delta = \|\mathbf{m}^{(i)} \mathbf{m}^{(i-1)}\|_{2} / \|\mathbf{m}^{(i-1)}\|_{2}$
- 5. Calculate data misfit ϕ_d
- 6. Update spatial weights, W_j , based on latest model

Until
$$\delta < \tau$$
 and $\phi_d \approx \phi_d^*$

Application to field data

- Furnas southwest iron oxide-copper-gold (IOCG) deposit in Carajas Mineral Province, Brazil.
- Copper-gold disseminated mineralization resulted from biotite-garnet-grunerite-magnetite hydrothermal alteration (Leao-Santos et al., 2015).

High-grade chalcopyrite and bornite ores have strong associations with the presence of magnetite.

 Absented Magnetic Data

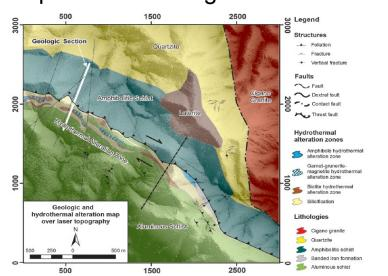


Figure 4: Alteration map in the study area. The mineralization zone is distributed along the northwest-southeast thrust fault (Leao-Santos et al., 2015).

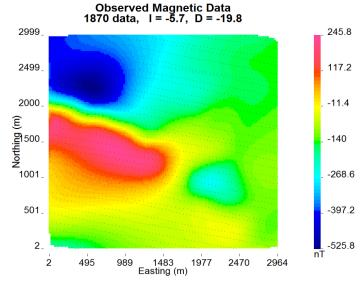


Figure 5: The magnetic total-field anomalies measured over the southwest Furnas deposit from an airborne magnetic survey.

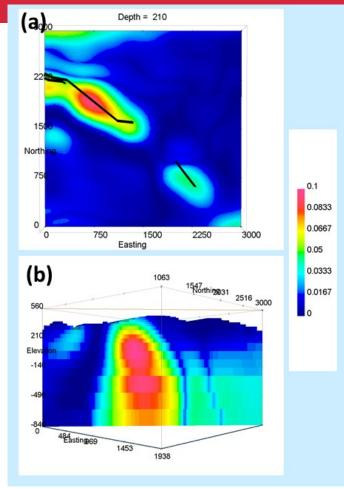


Figure 6: (a) Recovered effective susceptibilities from MCI by assuming 3 clusters. Black lines mark the locations of known orebodies. (b) A cross-section.

Conclusions

- MCI is an effective tool for interpreting magnetic data complicated by remanence at low latitudes.
- Allows to quantify the uncertainty of recovered magnetization directions by adjusting number of clusters.
- We have developed an inversion algorithm for estimating magnetization vectors and a workflow for assessing uncertainty.
- Successfully applied to field data.